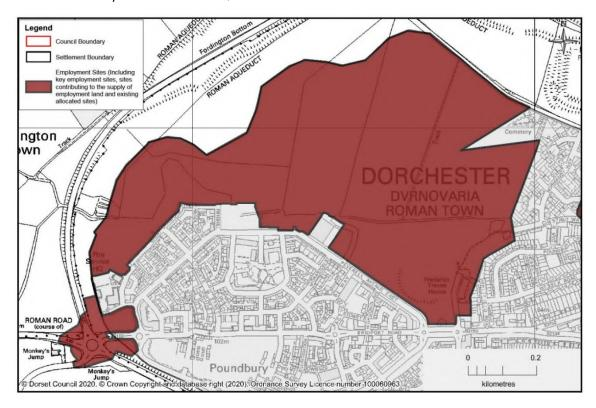
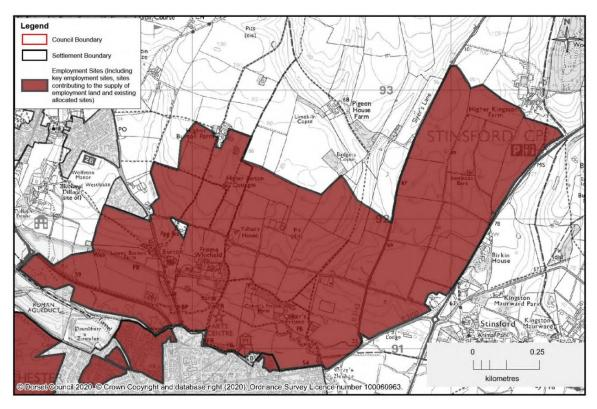
Central Dorset functional area

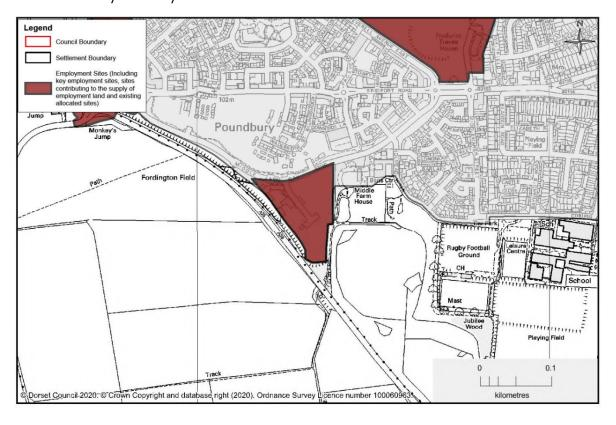
Dorchester - Poundbury Mixed Use Development ((N.B – Poundbury is identified as a mixed-use site, which will include employment and residential development, part of the site will contribute to the employment supply. The entire site is shown as the areas for employment development in the remaining part of the site have not yet been finalised).



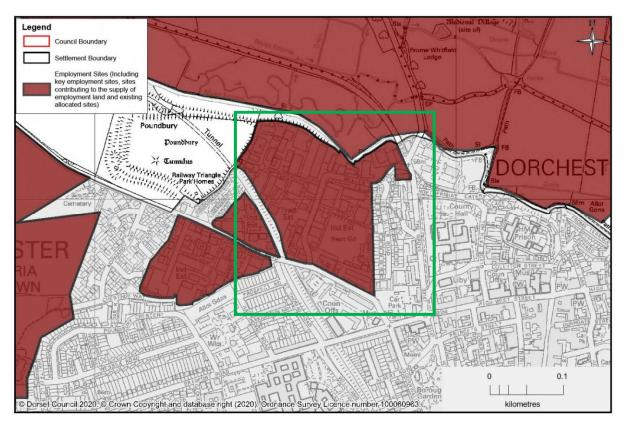
Dorchester - Land north of Dorchester (N.B – Land north of Dorchester is identified as a mixed-use site, which will include employment and residential development, part of the site will contribute to the employment supply. The entire site is shown as the area for employment development has not yet been identified).



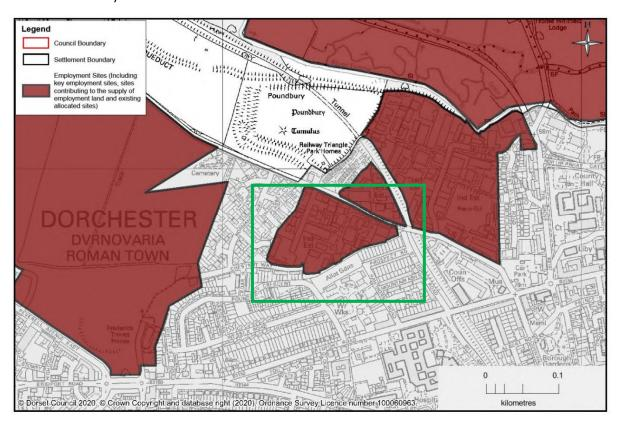
Dorchester - Poundbury Parkway Farm Business Site



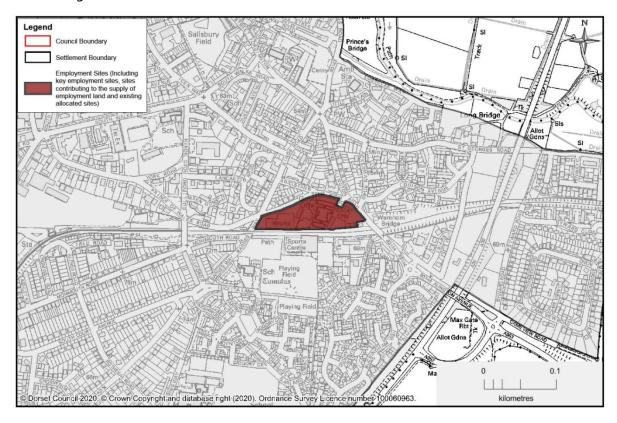
Dorchester - Marabout/The Grove Industrial Estate



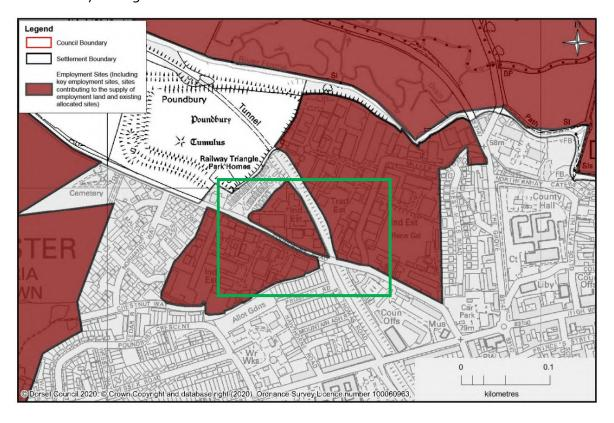
Dorchester - Poundbury West Industrial Estate



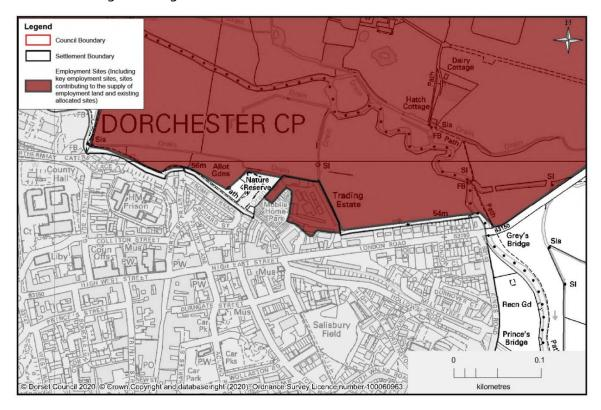
Dorchester - Allington Industrial Estate



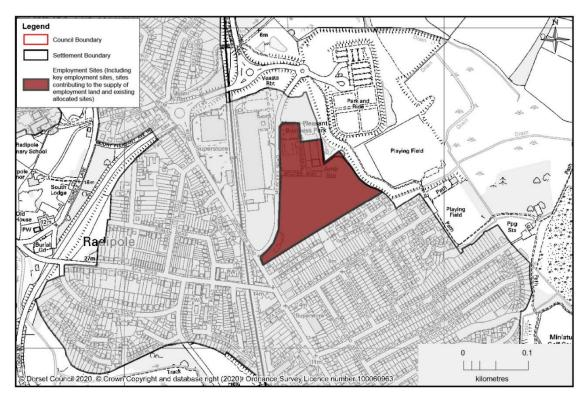
Dorchester - Railway Triangle Industrial Estate



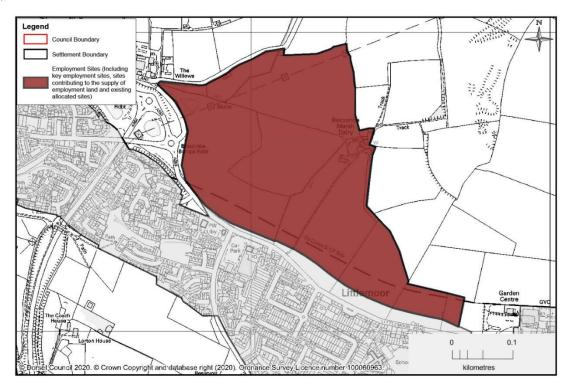
Dorchester - Casterbridge Trading Estate



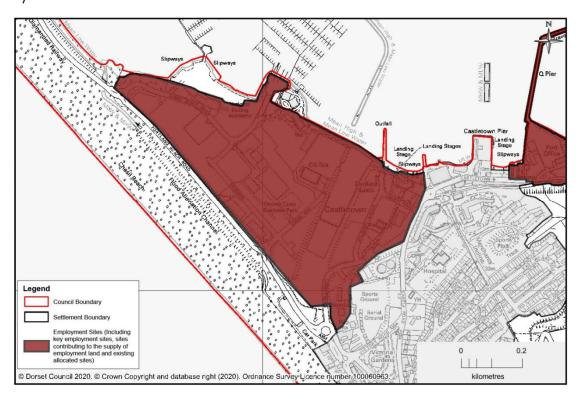
Weymouth - Mount Pleasant Business Park



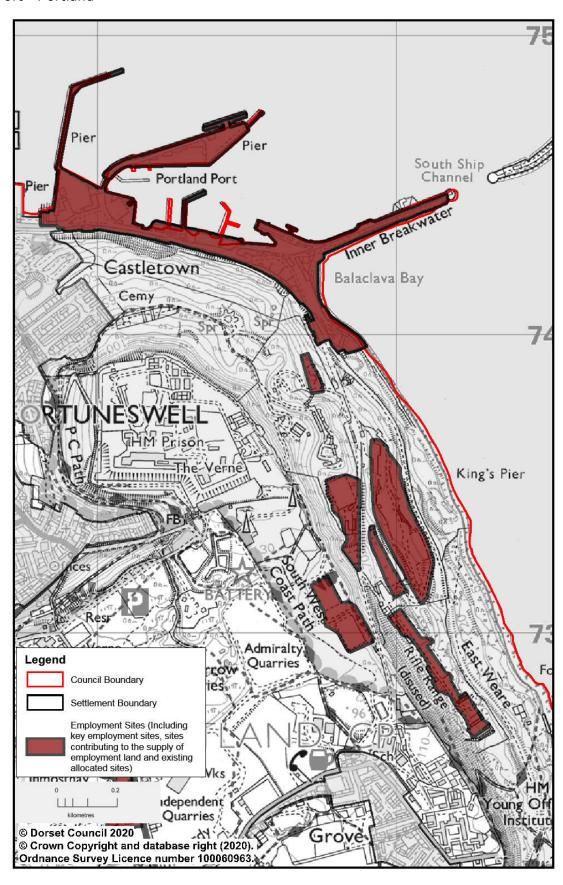
Weymouth - Littlemoor Urban Extension (N.B – Littlemoor Urban Extension is identified as a mixed-use site, which will include employment and residential development, part of the site will contribute to the employment supply. The entire site is shown as the area for employment development has not yet been identified).



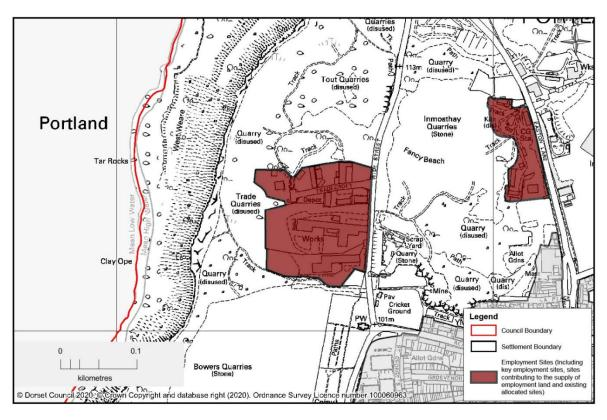
Osprey Quay - Portland



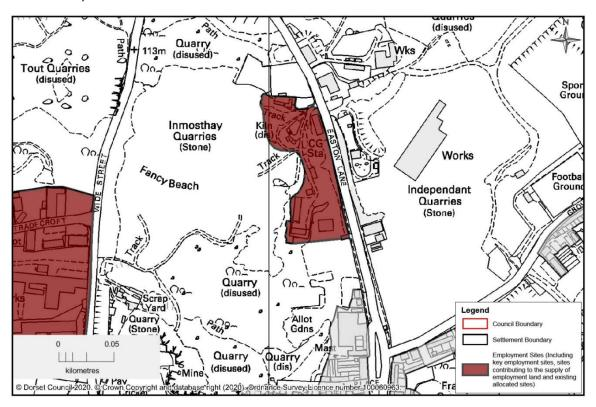
Portland Port - Portland



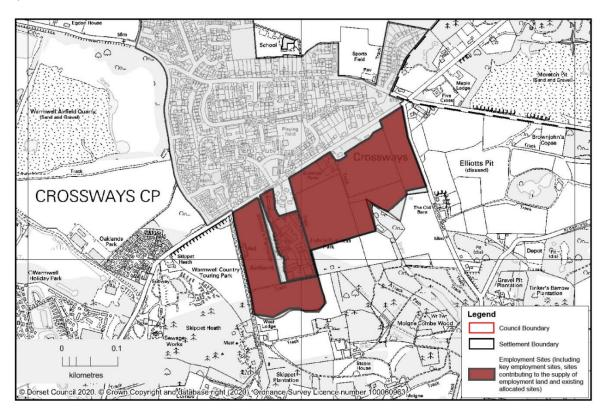
Portland - Tradecroft Industrial Estate



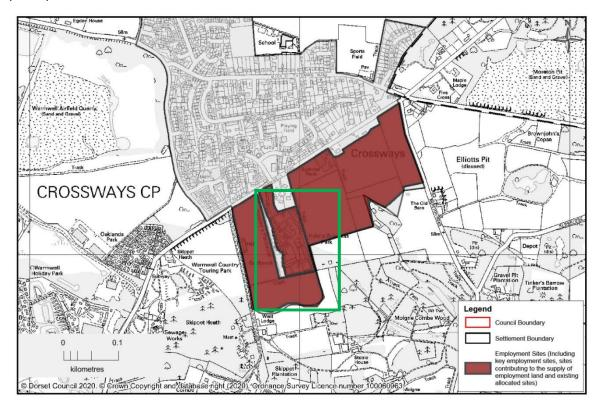
Portland - Inmosthay Industrial Estate



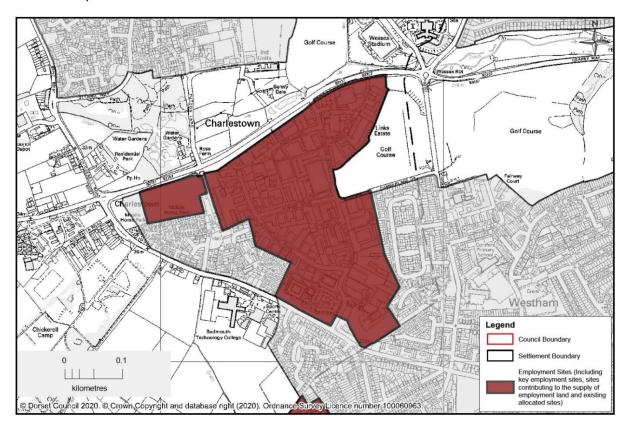
Crossways - South of Warmwell Road (N.B – South of Warmwell Road is identified as a mixed-use site, which will include employment and residential development, part of the site will contribute to the employment supply. The entire site is shown as the area for employment development has not yet been identified).



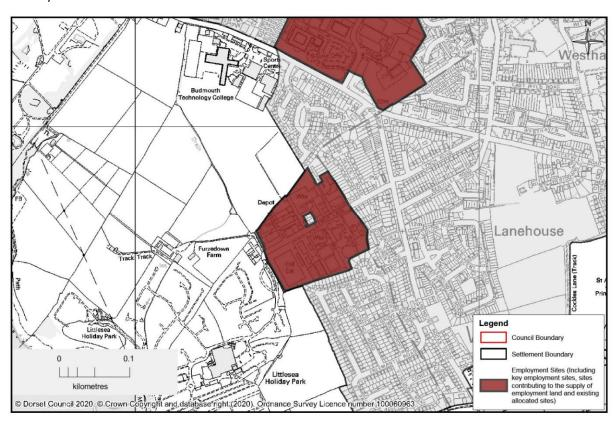
Crossways - Hybris Business Park



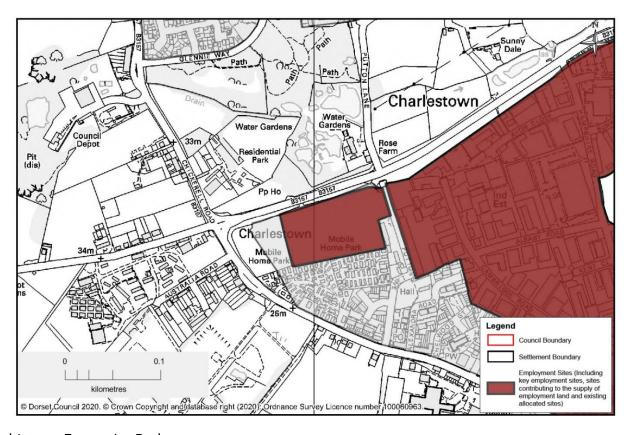
Chickerell - Granby Industrial Estate



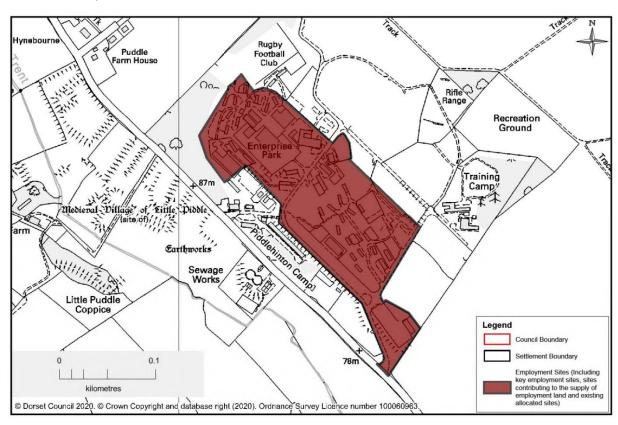
Chickerell - Lynch Lane Industrial Estate



Chickerell - Link Park

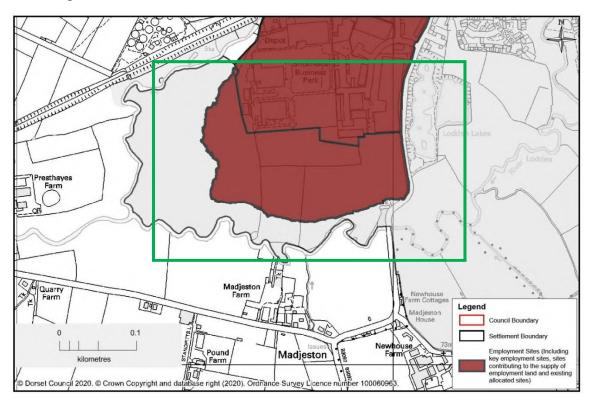


Piddlehinton - Enterprise Park

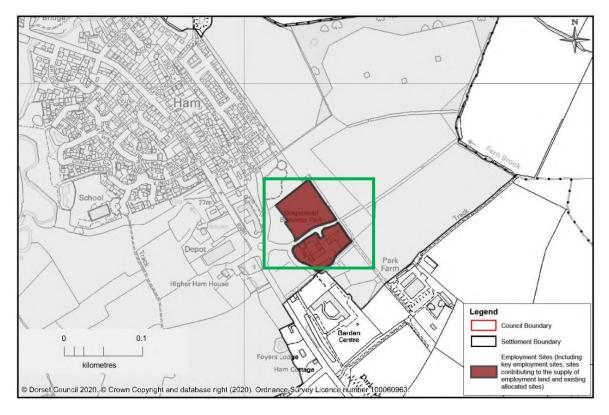


Northern Dorset functional area

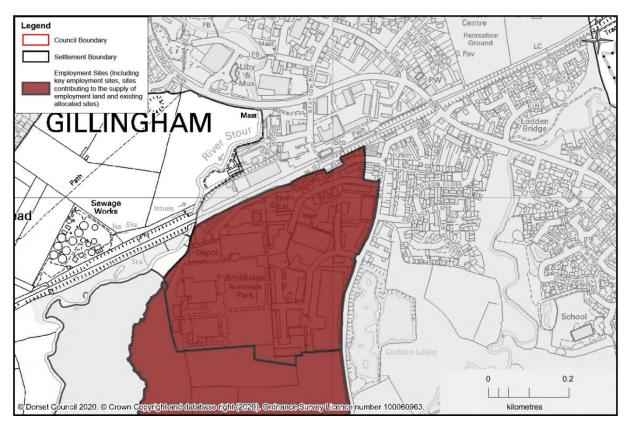
Gillingham - Gillingham Southern Extension



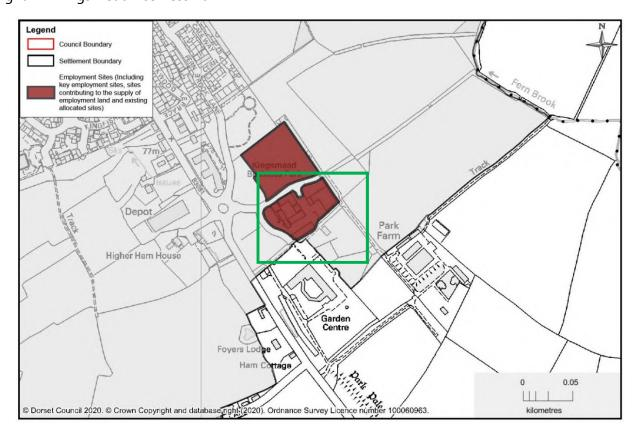
Gillingham - Land at Park Farm (northern portion)



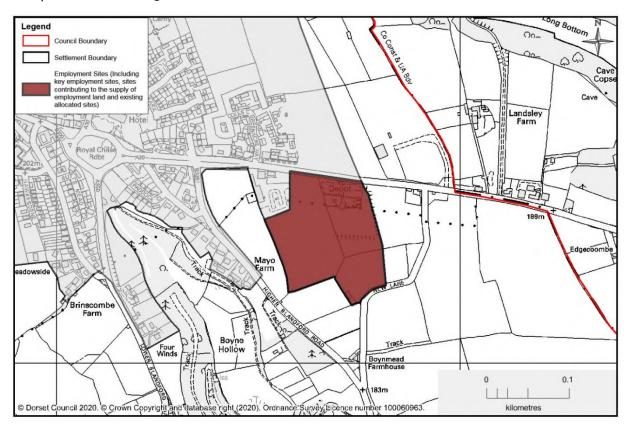
Gillingham - Brickfield Industrial Estate



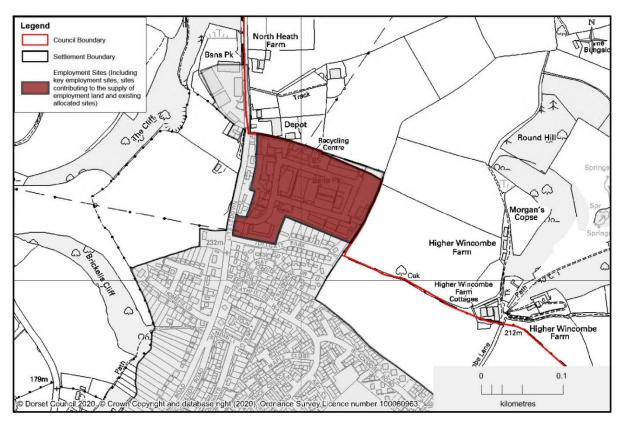
Gillingham - Kingsmead Business Park



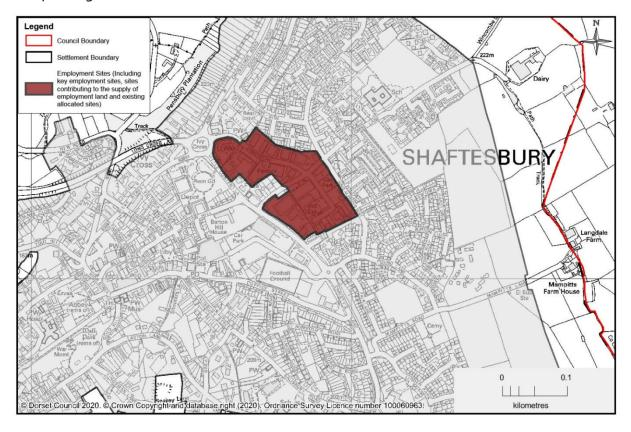
Shaftesbury - South of the A30



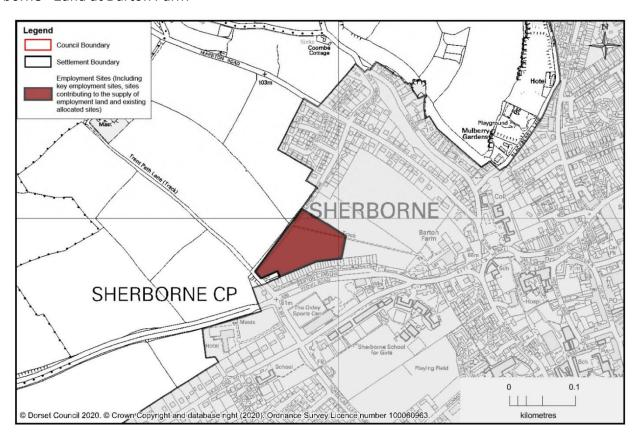
Shaftesbury - Wincombe Business Park



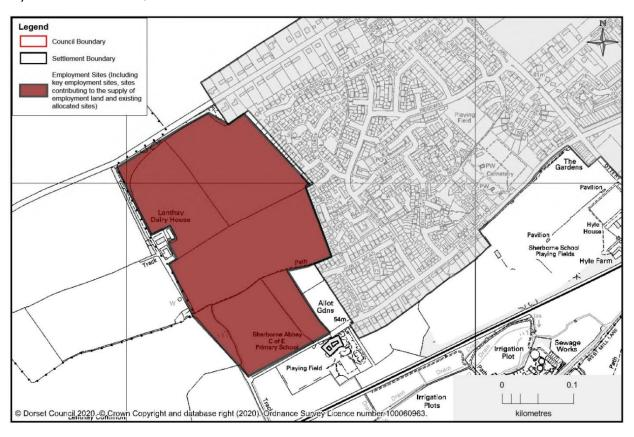
Shaftesbury - Longmead Industrial Estate



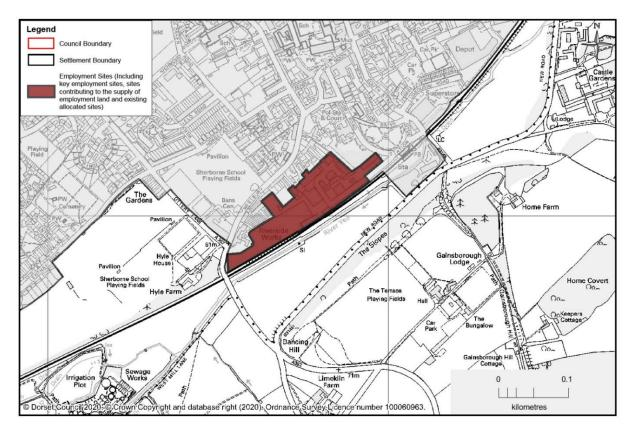
Sherborne - Land at Barton Farm



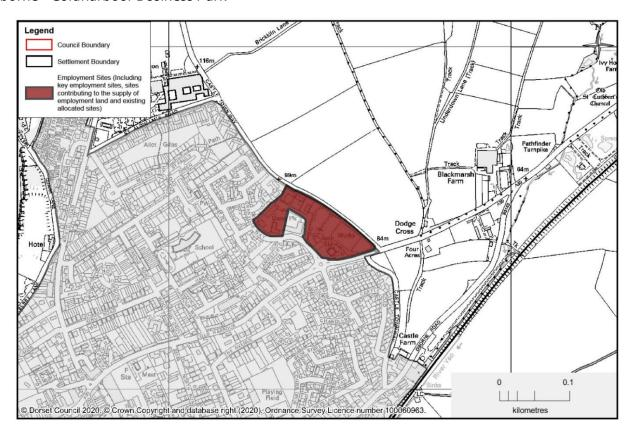
Sherborne - Land south of Bradford Road (N.B – Land south of Bradford Road is identified as a mixed-use, which will include employment and residential development, only a small part of the entire site will contribute to the employment supply. The entire site is shown as the area for employment development has not yet been identified).



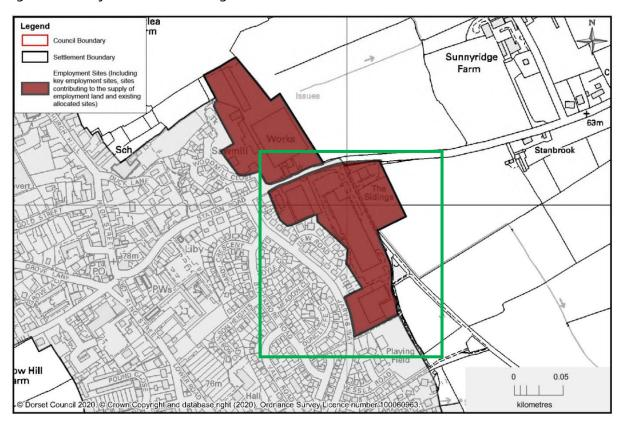
Sherborne - South Western Business Park



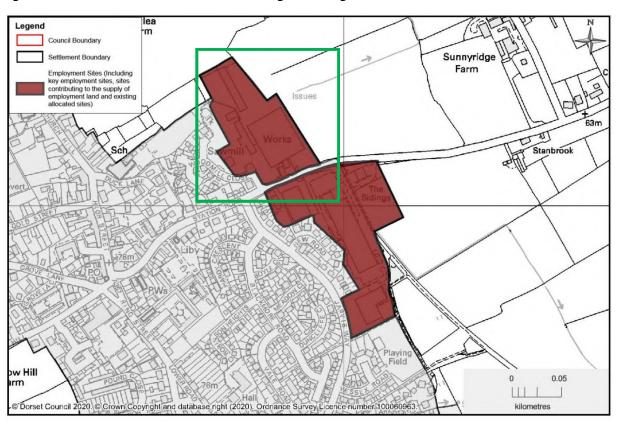
Sherborne - Coldharbour Business Park



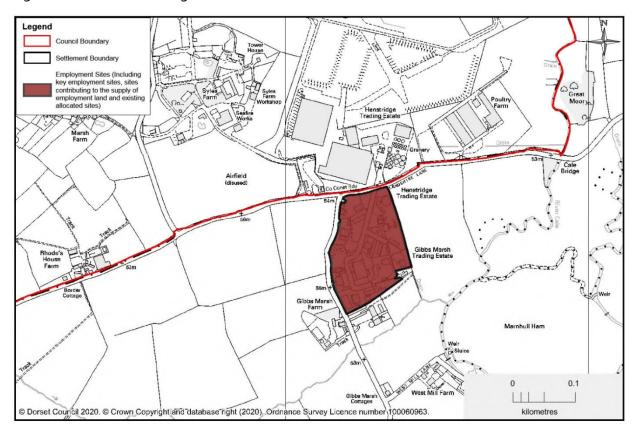
Stalbridge - Land Adjacent to the Sidings



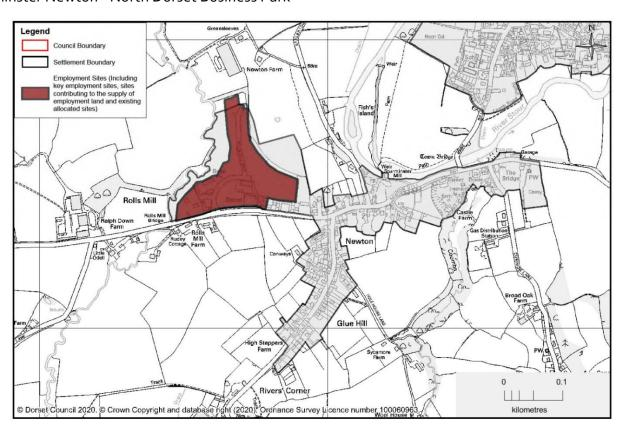
Stalbridge - Station Road Business Park/Stalbridge Trading Estate



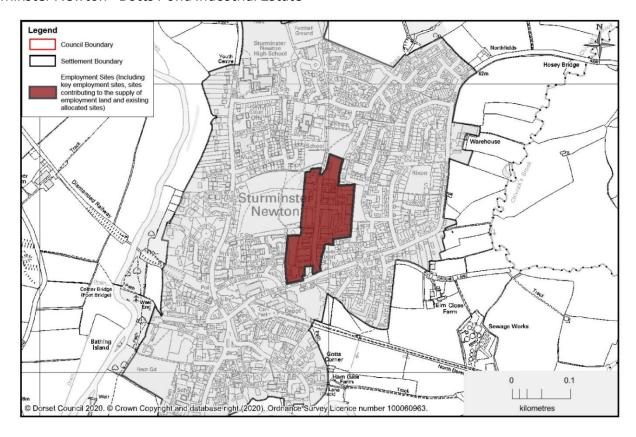
Stalbridge - Gibbs Marsh Trading Estate



Sturminster Newton - North Dorset Business Park

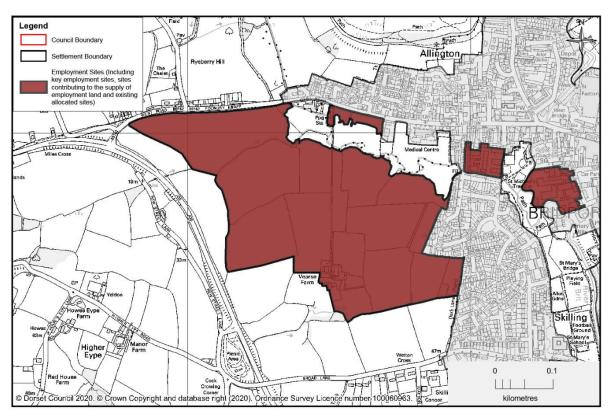


Sturminster Newton - Butts Pond Industrial Estate

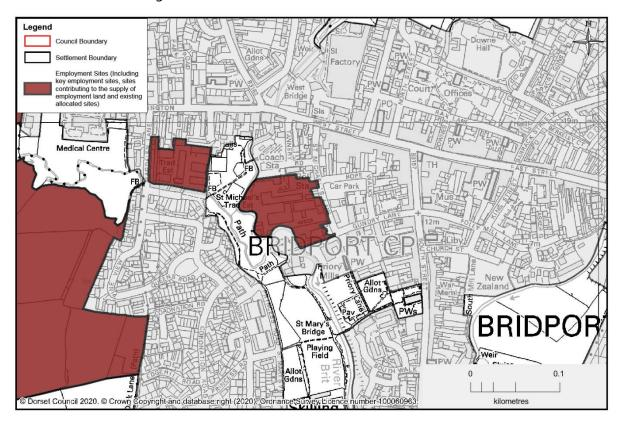


Western Dorset functional area

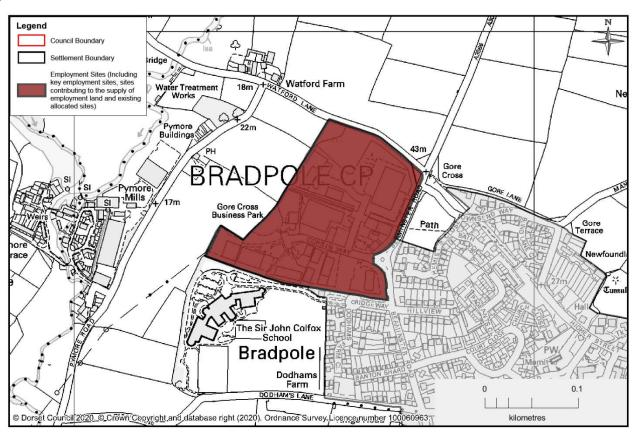
Bridport - Vearse Farm Urban Extension (N.B – Vearse Farm is identified as a mixed-use site, which will include employment and residential development, part of the site will contribute to the employment supply. The entire site is shown as the area for employment development has not yet been identified).



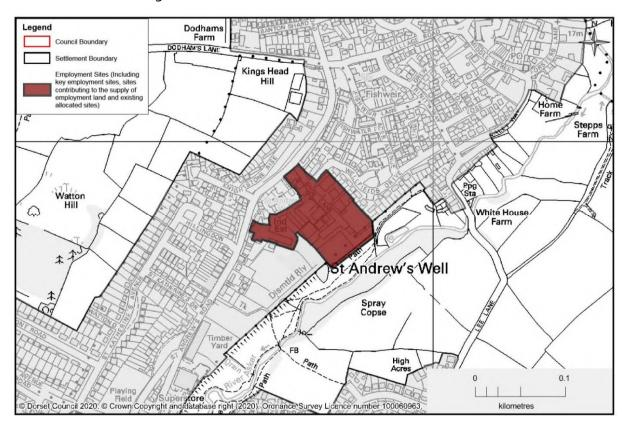
Bridport - St Michael's Trading Estate



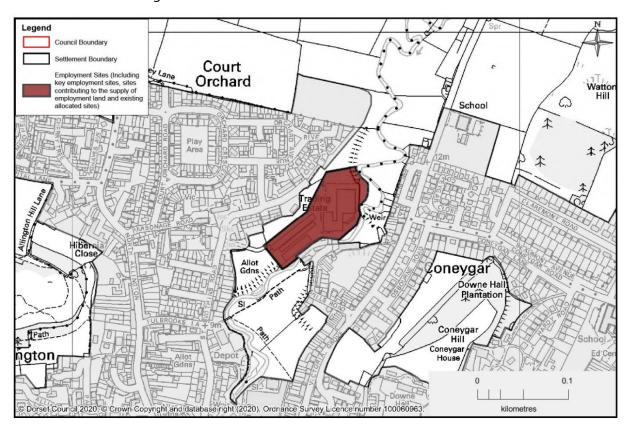
Bridport - Gore Cross



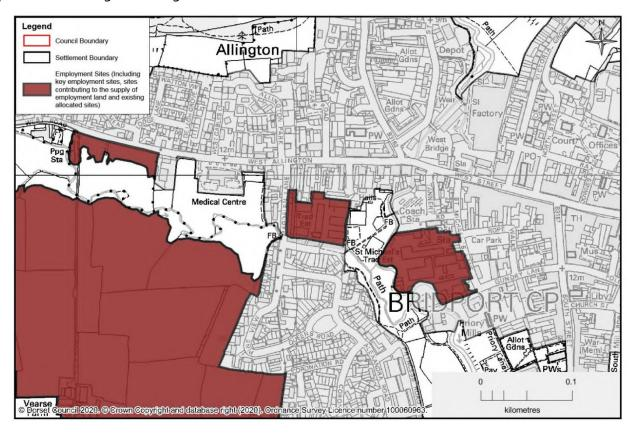
Bridport - St Andrews Trading Estate



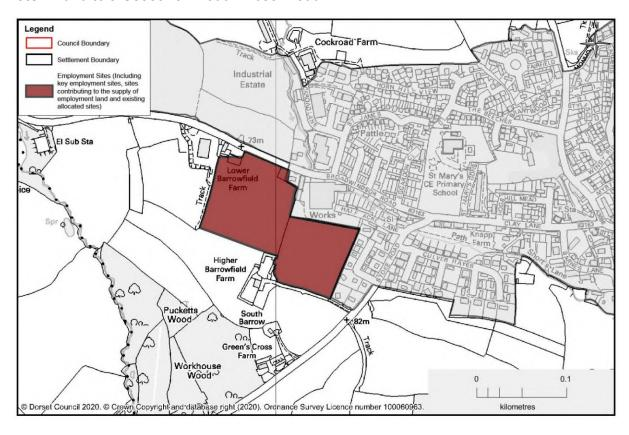
Bridport - North Mills Trading Estate



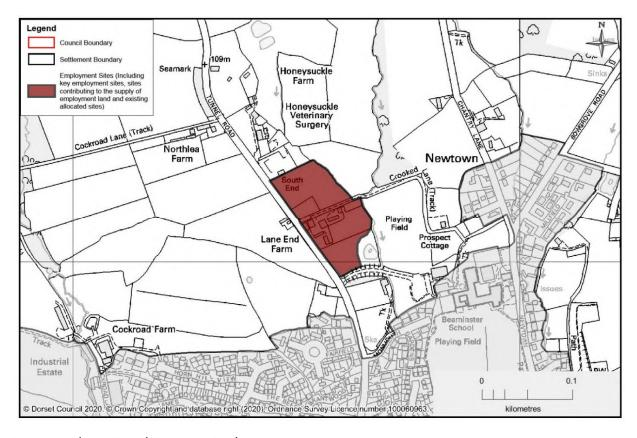
Bridport - Dreadnought Trading Estate



Beaminster - Land to the south of Broadwindsor Road



Beaminster - Land at Lane End Farm



Lyme Regis - Uplyme Road Business Park

