Inset 8 – Land at Canford Magna, Poole

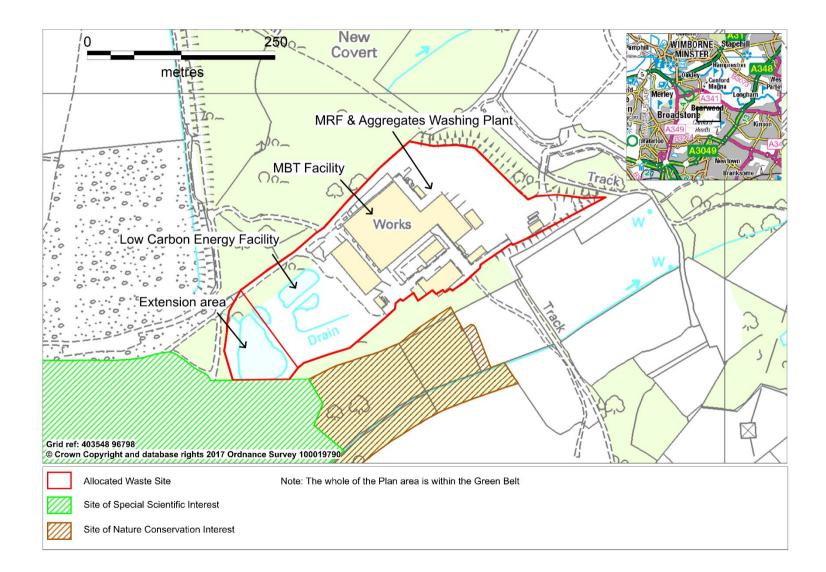
This is an existing complex of waste management facilities adjacent to the former Whites Pit landfill sites, including a Mechanical Biological Treatment Plant (MBT), a landfill gas compound and a Materials Recovery Facility (MRF). Permission has also been granted for the development of a Low Carbon Energy Facility (partly constructed), a standalone syn-gas production facility and an extension to the operational MRF.

This is an established facility, with dedicated access and with a relatively small number of sensitive receptors in the vicinity. The site is in the South East Dorset Green Belt but is identified in Poole's Development Plan as a Major Developed Site in the Green Belt.

There are opportunities to intensify waste management uses to manage larger quantities of waste and provide the ability to manage waste further up the waste hierarchy, within the existing site and on land to the west.

- 1. Preparation of a landscape design and management plan to include retention of existing vegetation including existing trees and woodland strip to provide a buffer between the site and the SNCI and to reduce visual impacts
- 2. Ecological mitigation likely to be required due to extension of the site and given proximity of the SSSI
- 3. Consideration given to how the continued use of the existing site may affect restoration of White's Landfill Site and potential biodiversity enhancements.

| Parish Council/Ward | Merley and Bearwood Ward, Borough of Poole |
|-------------------------------------|--|
| Site area | 6.77ha |
| | Existing site - 6.08ha |
| | Extension - 0.66ha |
| Existing land use | Existing waste management facility incorporating a mechanical biological treatment plant, a landfill gas compound and a materials recovery facility. Low carbon energy facility (partly constructed) |
| Proposed uses | Opportunities for intensification of the site including the management of an increased tonnage of non- hazardous waste. |
| Potential additional capacity | Circa 25,000tpa of capacity for residual waste management |
| Access | As existing, the site has a 1km dedicated hard surfaced haul road to light controlled junction on the A341, Magna Road |
| Sensitive receptors | Canford Park Arena and sports ground is adjacent to the northern boundary of the site. There are no residential properties within 250m |



Inset 9 – Land at Mannings Heath Industrial Estate, Poole

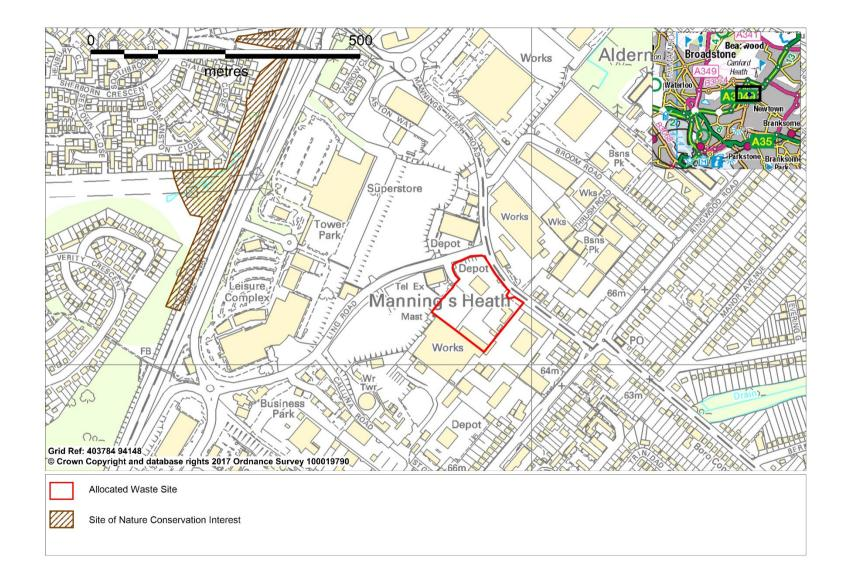
Mannings Heath is in a good strategic location, situated within an industrial area, allocated employment land with relatively good access. There are a number of waste management uses on the wider industrial estate.

The site comprises an existing waste transfer station dealing with the receipt, bulking and transfer of commercial and industrial waste. The site consists of a group of waste processing, workshop, maintenance and office buildings.

There are considered to be opportunities to re-develop and intensify waste management uses on this site, including the development of facilities for the management of non-hazardous waste, to enable it to be pushed up the waste hierarchy. The proposed uses are likely to replace permitted, activities.

- 1. Proposals should incorporate improvements to ensure safe access and egress to and from the site. Site layout and design should provide capacity to ensure there is no potential queueing on the highway.
- 2. Careful consideration should be paid to the amenity of local residents and nearby businesses and mitigation built into proposals to reduce effects from odour, dust etc.
- 3. Preparation of a comprehensive landscape design and management plan.

| Parish Council/Ward | Newtown Ward, borders Alderney Ward to the east, Borough of Poole |
|-------------------------------------|---|
| Site area | 1.60ha |
| Existing land use | Allocated employment land |
| | Existing waste management facility incorporating materials recovery facility and waste transfer. |
| Proposed uses | Opportunities for intensification of the site comprising the management of non-hazardous waste through the preparation of Refused Derived Fuel (RDF) or Solid Recovered Fuel (SRF) |
| Potential additional capacity | Site has been assessed for its potential to manage up to 100,000tpa of residual waste through preparation of RDF/SRF |
| Access | Access onto Ling Road |
| Sensitive receptors | Residential properties within 250m |
| | Tower Park entertainment complex and Tesco adjacent to site. |



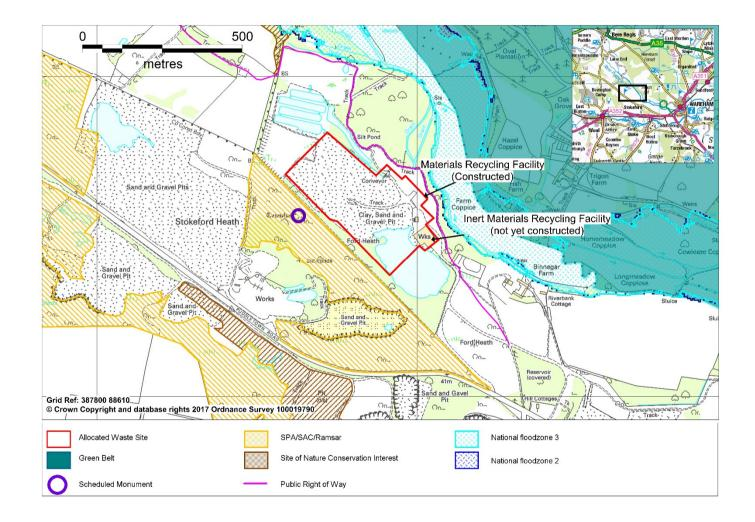
Inset 10 – Binnegar Environmental Park, East Stoke

Binnegar Environmental Park lies to the north of an active sand and gravel quarry, located on Puddletown Road at East Stoke. The site is on an area of previously worked land. The park was granted planning permission for a variety of waste uses in 2010. A materials recycling facility has been built, but has since been mothballed. There is also permission for an in-vessel composting facility and inert waste recycling facility but these have not been constructed.

There are considered to be opportunities to re-develop and intensify waste management uses on this site, including the development of facilities for the management of non-hazardous waste, to enable it to be pushed up the waste hierarchy. The proposed uses are likely to replace existing activities and permitted undeveloped uses.

| Parish Council/Ward | East Stoke Parish Council, Purbeck |
|-------------------------------------|--|
| Site area | 9.92ha |
| Existing land use | Existing permitted waste management facility incorporating materials recovery facility. Inert recycling facility and in-vessel composting (permitted not developed) |
| Proposed uses | Opportunities for intensification of the site including the management of non-hazardous waste |
| Potential additional capacity | Site has been assessed for its potential to manage up to 100,000tpa of residual waste |
| Access | As existing, from Puddletown Road |
| Sensitive receptors | There are several properties situated in close proximity. The site is adjacent to Stokeford Heath SSSI and Dorset Heathlands SAC. Buddens Farm SNCI lies to the north. |

- 1. Appropriate assessment in accordance with the Conservation of Habitats and Species Regulations 2017.
- 2. The site should be subject to a detailed landscape and visual impact assessment and preparation of a comprehensive Landscape and Ecological Masterplan for the site. This should demonstrate how impacts will be minimised, particularly from any stack by its design, formation level, colour, texture and overall height. This should also give regard to how lighting on the site will be minimised. Proposals should also incorporate appropriate screening to ensure protection of adjacent public right of way.
- 3. Consideration of appropriate HGV routes should be built into any proposals.
- 4. Consideration will need to be given to the impact of development on the setting of the Scheduled Monument situated south-west of the site. Archaeological assessment and evaluation to accompany and inform application.
- 5. A site specific strategy of surface water management should demonstrate that runoff rates are not increased and therefore do not contribute to a cumulative impact or off site downstream worsening of flood risk.



Inset 11 – Bourne Park, Piddlehinton

The site is allocated to address the identified need for additional capacity for the management of green waste in western Dorset.

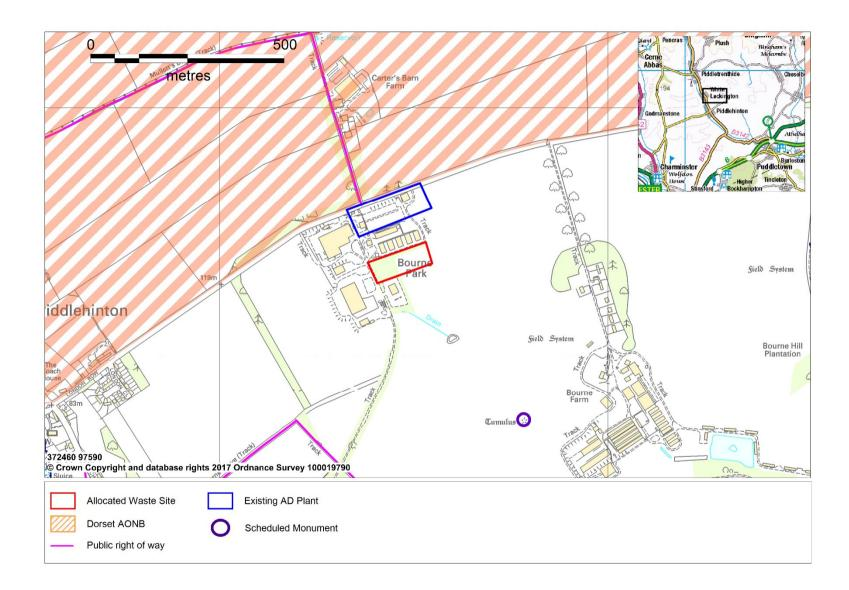
An existing anaerobic digestion (AD) plant is located at the northern end of Bourne Park, which manages food waste and agricultural slurry.

This site could accommodate open windrow composting of green waste collected from the western Dorset area. Locating composting alongside the existing AD facility provides benefits. There is the option to take softer green waste into the AD process and both operations could share facilities such as the weighbridge. Leachate from the composting operations could also be used in the AD process if required.

- 1. The scale, height, mass and overall design of all structures, boundary features and other infrastructure, including lighting, should respect the site's overall open character and help to minimise landscape and visual impacts.
- 2. Assessment of the potential impact on Scheduled Monument 1004550 ('Round Barrow SW of Bourne Farm').
- 3. Access to the site should be via the existing Piddlehinton Enterprise Park, avoiding London Row.
- 4. Phase 1 habitat survey to accompany and inform application.
- 5. Archaeological assessment and/or evaluation to accompany and inform application.

| Parish | Piddlehinton Parish Council, West Dorset |
|---------------|--|
| Council/Ward | |
| Site area | 0.90ha |
| Existing land | Agriculture |
| use | |
| Proposed uses | Green waste composting |
| Access | As existing AD facility, access from the B3143 to the south via Piddlehinton Enterprise Park |
| Sensitive | The Dorset AONB boundary runs to the north of the |
| receptors / | site |
| designations | |
| | Site is within Source Protection Zone 1 |





Inset 12 – Gillingham Sewage Treatment Works

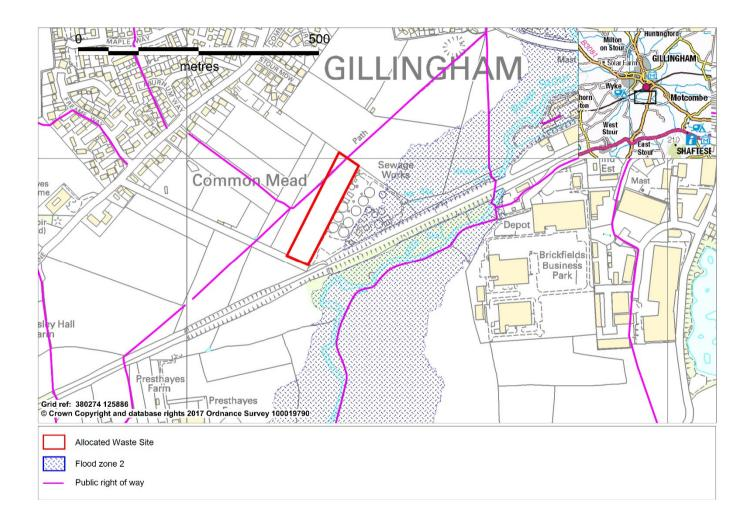
This site comprises land to the north west of Gillingham's existing sewage treatment works. The site is surrounded by agricultural land to the north and west and is adjacent to the London to Exeter mainline railway to the east. The site is allocated to form an extension to the existing facility. The requirement for additional capacity is driven by expansion of the town.

Additional sewage treatment capacity would include hydraulic units, biological units, a chemical dosing plant and additional sludge holding/storage tank(s). Concrete and steel tanks would house the proposed processes with associated mechanical and electrical process plant, equipment, controls, site roads and paths.

The extension area will also allow for landscape mitigation to be built into future development, such as hedge and tree screening.

- 1. Development would require diversion and part extinguishment of public right of way N64/51.
- 2. Preparation of a comprehensive landscape masterplan which aims to retain, protect and enhance existing vegetation, trees and hedgerows.
- 3. Preparation of an odour management plan.
- 4. Archaeological assessment to accompany and inform application.

| Parish | Gillingham Town Council, North Dorset |
|---------------|---|
| Council/Ward | |
| Site area | 1.15ha |
| Existing land | Agriculture |
| use | |
| Proposed uses | Sewage treatment works (extension to existing facility) |
| Access | Access as existing via Common Mead Lane |
| Sensitive | A public right of way crosses the northern part of the |
| receptors / | site |
| designations | |



Inset 13 – Maiden Newton Sewage Treatment Works

The site comprises land to the north west of the existing sewage treatment plant situated to the south of Maiden Newton. The site is surrounded by agricultural land and the Weymouth to Bristol mainline railway to the west. Growth of the facility's catchment will put increased pressure on the existing facility, resulting in the need for expansion. The site is allocated for an extension to the existing sewage treatment works. The extension area will allow for landscape mitigation to be built into future development, such as hedge and tree screening.

Additional sewage treatment capacity would include hydraulic units, biological units, a chemical dosing plant and additional sludge holding/storage tank(s). Concrete and steel tanks would house the proposed processes with associated mechanical and electrical process plant, equipment, controls, site roads and paths.

- 1. Comprehensive landscape masterplan scheme of hedge and copse planting to mitigate impacts on the open countryside in this part of the AONB.
- 2. Phase 1 & 2 habitat survey, botanical survey and reptile survey to accompany and inform application.
- 3. Preparation of an odour management plan.
- 4. Archaeological assessment to accompany and inform application.

| Parish | Maiden Newton, West Dorset |
|-----------------------|--|
| Council/Ward | |
| Site area | 0.38ha |
| Existing land | Agriculture |
| use | |
| Proposed uses | Sewage treatment works (extension to existing facility) |
| Access | As existing via Combe Side and onto Dorchester Rd. |
| Sensitive receptors / | The site is within the Dorset AONB. |
| designations | Langcombe Bottom SNCI. |

