

Reference: WP09 Civil parish and district: Maiden Newton, West Dorset District

Counci

Site Name: Maiden Newton Sewerage Treatment Works National Grid Reference: centred on SY 60455 97313

**Current use:** Agriculture **Site area:** *c.* 0.377ha

# Heritage assets on the Site and in the environs

A research buffer of 500m was utilised to assess the presence of archaeological sites and heritage assets (**Table 1**; **Figure 1**). There are no recorded designated or non-designated assets on the Site. A Scheduled Monument, comprising a medieval field system is situated within the research radius (**Figure 1** no. **1**), *c*. 75m to the north of the Site. The Church of St Francis (**Figure 1** no. **2**), *c*. 450m to the west of the Site is Grade II\* Listed. It has a further four Grade II Listed structures associated with the churchyard (**Figure 1** nos. **3-6**), and there is a Grade II Listed 18<sup>th</sup> century cottage slightly to the north-west of the church (**Figure 1** no. **7**). The Maiden Newton Conservation Area (**Figure 1** no. **14**) just meets the research area to the northwest of the Site. The area of the church also has two non-designated assets, the shrunken medieval settlement and a findspot of post-medieval material (**Figure 1** nos. **8** & **9**). In addition, there are two WWII pillboxes on the line of the railway *c*. 300m to the north and to the south of the Site (**Figure 1** nos. **10**, **11** & **12**). To the north of the Site, the extension of the Scheduled area of medieval fields has been recognised as a non-designated asset (**Figure 1** no. **13**).

Table 1. Asset summary

LISTED BUILDINGS		SMS		NON-DESIGNATED	
ON SITE	RESEARCH RADIUS	ON SITE	RESEARCH RADIUS	ON SITE	RESEARCH RADIUS
NA	6	NA	1	NA	6

There are a number of designated assets within the research area which may have their settings and therefore significance affected by development of the Site (**Table 2**).

Table 2. Designated assets with possible settings issues

DESCRIPTION	DESIGNATION	SIGNIFICANCE	POTENTIAL INTERVISIBILITY
Field System HE Ref. 1002866	Scheduled Monument	Highest Significance	Υ
Church of St Francis HE Ref. 1288446	Grade II*	Highest Significance	Y
4 x Monuments associated with Church HE Refs. 1215028; 1215030; 1215031; 1215032	Grade II	Less than the Highest Significance	Y
Cottage HE Ref. 1214759	Grade II	Less than the Highest Significance	Υ





Figure 1. Heritage Assets within a 500m buffer zone of the Site



Reference: WP13 Civil parish and district: Charminster, West Dorset District

Counci

Site Name: Charminster National Grid Reference: centred on SY 67642 92948

**Current use:** Agriculture/existing buildings **Site area:** *c.* 0.40ha

# Heritage assets on the Site and in the environs

A research buffer of 500m was utilised to assess the presence of archaeological sites and heritage assets (**Table 3**; **Figure 2**). There are no recorded designated or non-designated assets on the Site. There is a Scheduled medieval settlement situated on the edge of the research area to the north (**Figure 2** no. 1). The Charminster Conservation Area (**Figure 2** no. 34) is situated within *c*. 100m to the east of the Site, and there are a total of 14 Listed buildings associated with the core area of the village *c*. 200-300m to the west-south-west. This includes the Grade I Listed church of St Mary, and Grade II Listed war memorial, monuments, bridge and residential dwellings (**Figure 2** nos. 2-15). The surrounding area also contains a total of 19 non-designated assets. A prehistoric pit was located *c*. 300m to the south-south-east of the Site (**Figure 2** no. 32). Iron Age and Romano-British occupation has been located at Meadow View, *c*. 300m to the south (**Figure 2** no. 31). Post-Roman/early medieval burials have been excavated near the church, *c*. 300m to the east of the Site (**Figure 2** no. 16). A medieval building was identified *c*. 250m to the south of the Site (**Figure 2** no. 33). Medieval lynchets and boundaries occur immediately adjacent to the Site to the south, *c*. 500m to the east, *c*. 400m to the north, and *c*. 300m to the west (**Figure 2** nos. 19, 21, 26 & 29). There are similar features of medieval or later date to the east and north-east of the Site (**Figure 2** nos. 18, 22 & 24. In addition, post-medieval water meadows and drainage features are situated immediately to the east of the Site and *c*. 300m to the south-west (**Figure 2** nos. 17, 20 & 30). Additional undated boundaries are known *c*. 500m to the north (**Figure 2** nos. 25 & 28).

Table 3. Asset summary

LISTED BUILDINGS		SMS		NON-DESIGNATED	
ON SITE	RESEARCH RADIUS	ON SITE	RESEARCH RADIUS	ON SITE	RESEARCH RADIUS
NA	14	NA	1	NA	19

There are a number of designated assets within the research area which may have their settings and therefore significance affected by development of the Site (**Table 4**).

Table 4. Designated assets with possible settings issues

DESCRIPTION	DESIGNATION	SIGNIFICANCE	POTENTIAL INTERVISIBILITY
Medieval settlement HE Ref. 1020183	Scheduled Monument	Highest Significance	Υ
Parish Church of St Mary HE Ref. 1324019	Grade I	Highest Significance	Υ
Memorial, monuments and bridge HE Ref. 1428079; 1119098; 1119135	Grade II	Less than the Highest Significance	Y – possibly screened by buildings
10 x residential dwellings HE Ref. 1119097; 1119099; 1119100; 1324020; 1153994; 1324000; 1154011; 1323999; 1119096; 1119133	Grade II	Less than the Highest Significance	Y - some possibly screened by buildings



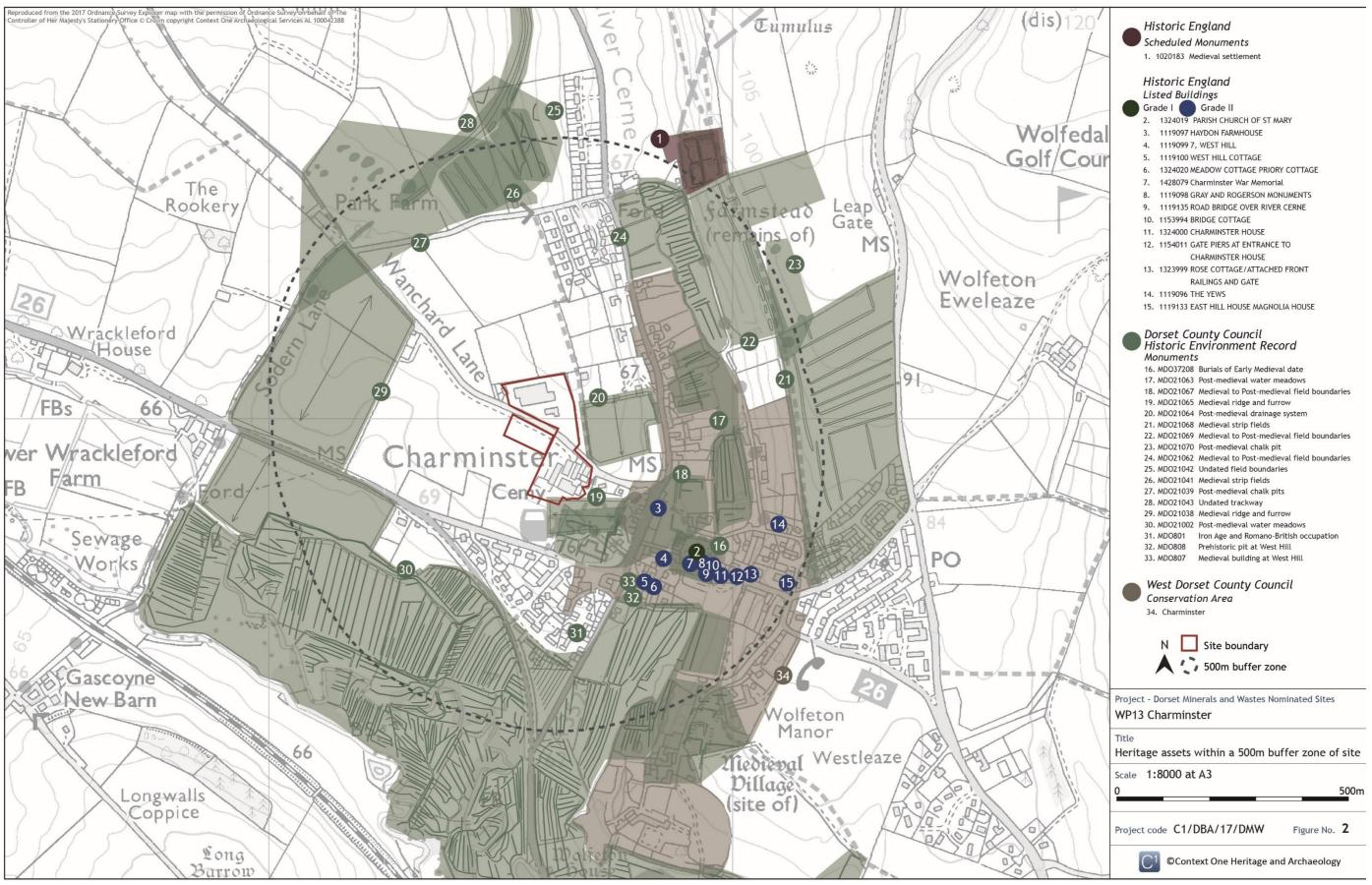


Figure 2. Heritage Assets within a 500m buffer zone of the Site



Reference: WP15 Civil parish and district: Wareham St Martin, Purbeck District

Counci

Site Name: Blackhill Road Holton Heath National Grid Reference: centred on SY 95001 90925

**Current use:** Industrial buildings **Site area:** *c.* 0.50ha

# Heritage assets on the Site and in the environs

A research buffer of 500m was utilised to assess the presence of archaeological sites and heritage assets (**Table 5**; **Figure 1**). There are no recorded designated assets on the Site, but the entire Site is part of the wider area of the non-designated asset of the Royal Navy Cordite Factory (**Figure 3** nos. **6** & **7**). The Scheduled areas of the Cordite Factory are situated within 200m to the west and north of the Site (**Figure 3** no. **1**), and several Grade II Listed buildings which were part of the factory are located beyond the research area, but within the area of the factory, to the west and south-west (**Figure 3** nos. **2-5**). In addition, there is a non-designated sewage works (**Figure 3** no. **9**) *c*. 450m to the south-east of the Site. There is also a modern spoil dump (**Figure 3** no. **8**) *c*. 500m to the south-east.

Table 5. Asset summary

1					
LISTED BUILDINGS		SMS		NON-DESIGNATED	
ON SITE	RESEARCH RADIUS	ON SITE	RESEARCH RADIUS	ON SITE	RESEARCH RADIUS
NA	4	NA	1	1	3

There are a number of designated assets within the research area which may have their settings and therefore significance affected by development of the Site (**Table 6**).

Table 6. Designated assets with possible settings issues

DESCRIPTION	DESIGNATION	SIGNIFICANCE	POTENTIAL INTERVISIBILITY
Royal Navy Cordite Factory HE Ref. 1019151	Scheduled Monument	Highest Significance	Υ
Cordite Factory Cooker House HE Ref. 1382118	Grade II	Less than the Highest Significance	Υ
Cordite Factory Main offices HE Ref. 1382125	Grade II	Less than the Highest Significance	Υ
Cordite Factory heat test laboratory HE Ref. 1382128	Grade II	Less than the Highest Significance	Υ
Cordite Factory Main laboratories HE Ref. 1382127	Grade II	Less than the Highest Significance	Υ





Figure 3. Heritage Assets within a 500m buffer zone of the Site



Reference: WP14

**Civil parish and district:** Piddlehinton, West Dorset District Council

National Grid Reference: centred on SY 72395 97603

**Site area:** *c.* 0.90ha

Heritage assets on the Site and in the environs

Site Name: Bourne Park Piddlehinton

**Current use:** Existing structures

A research buffer of 500m was utilised to assess the presence of archaeological sites and heritage assets (**Table 7**; **Figure 4**). There are no recorded designated or non-designated assets on the Site. Two Scheduled Monuments are within, or just beyond, the research radius. A Bronze Age bowl barrow is situated 500m to the south-south-east of the Site (**Figure 4** no. **1**). The deserted medieval settlement of Little Piddle is *c*. 700m to the south-west (**Figure 4** no. **2**). In addition, a non-designated barrow is situated *c*. 350m to the north-north-east of the Site (**Figure 4** no. **3**), and an Iron Age field system is located just beyond the research area at Bourne Farm to the south-east (**Figure 4** no. **4**).

Table 7. Asset summary

LISTED BUILDINGS		SMS		NON-DESIGNATED	
ON SITE	RESEARCH RADIUS	ON SITE	RESEARCH RADIUS	ON SITE	RESEARCH RADIUS
NA	NA	NA	2	NA	2

There two designated assets within or just beyond the research area which may have their settings and therefore significance affected by development of the Site (**Table 8**).

Table 8. Designated assets with possible settings issues

DESCRIPTION	DESIGNATION	SIGNIFICANCE	POTENTIAL INTERVISIBILITY
Bronze Age barrow HE Ref. 1004550	Scheduled Monument	Highest Significance	Υ
Medieval settlement of Little Piddle HE Ref. 1019410	Scheduled Monument	Highest Significance	Υ



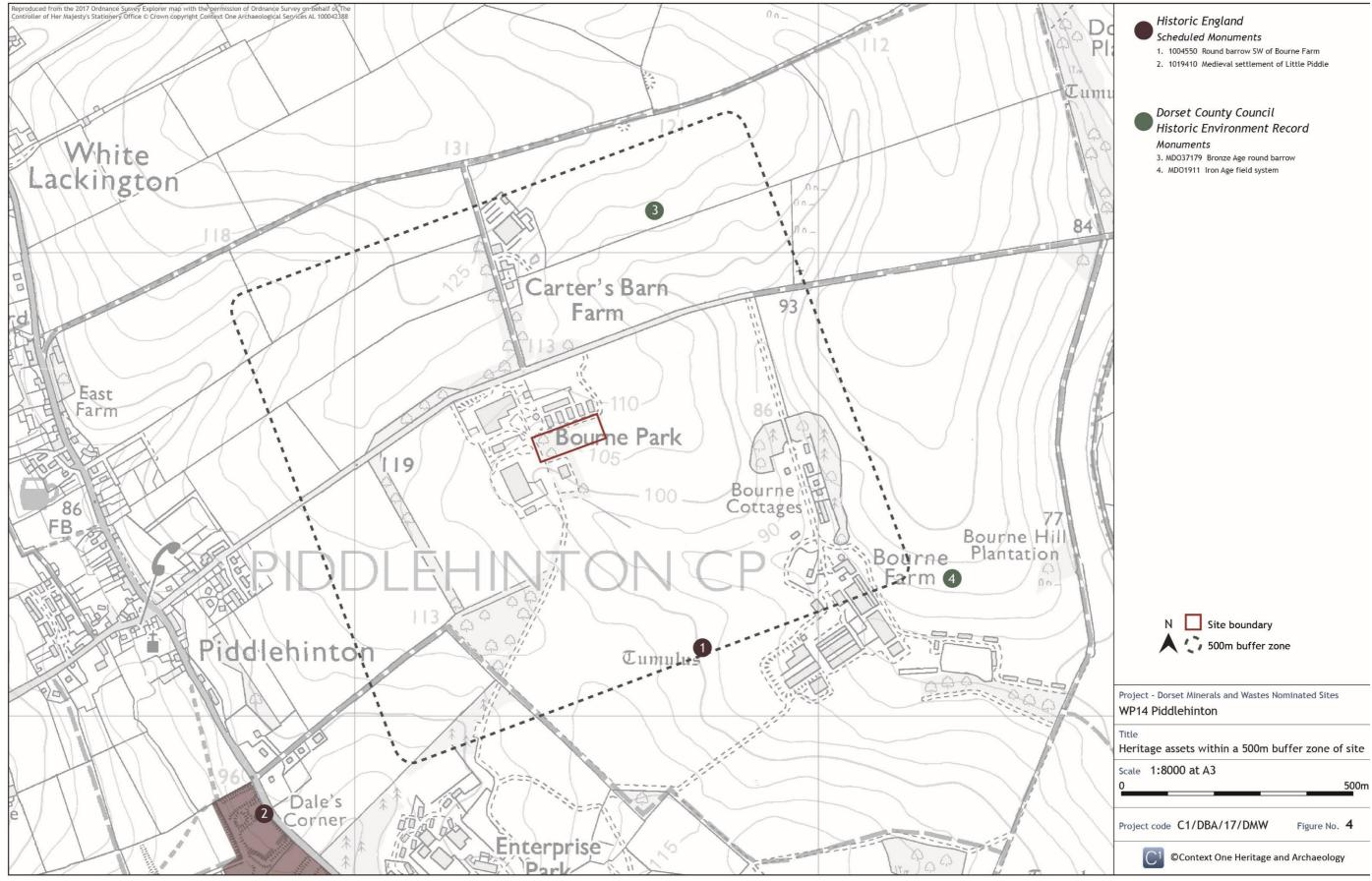


Figure 4. Heritage Assets within a 500m buffer zone of the Site



Reference: WP08 Civil parish and district: Gillingham,

North Dorset District Council

Site Name: Gillingham Sewerage Treatment Works National Grid Reference: centred on ST 8027 2590

**Current use:** Agriculture **Site area:** *c.* 1.15ha

# Heritage assets on the Site and in the environs

A research buffer of 500m was utilised to assess the presence of archaeological sites and heritage assets (**Table 9**; **Figure 5**). There are no recorded designated or non-designated assets on the Site. There are a total of seven Grade II Listed buildings *c*. 450m to the north of the Site within Wyke Conservation Area (**Figure 5** nos. **2-8** & **23**), whilst the Gillingham Conservation Area stretches away to the north-west (**Figure 5** no. **24**). A further Grade II Listed building, Madjestone Farm House, lies beyond the research area to the south (**Figure 5** no. **9**). The Scheduled Monument of King's Court Palace moated site (**Figure 5** no. **1**), *c*. 1.2km distant to the east-north-east of the Site, is a significant component of the local medieval landscape. There were three areas of medieval settlement situated *c*. 450m to the north-west of the Site (**Figure 5** nos. **14**, **15** & **18**). Close to these assets there was Bronze Age (**Figure 5** no. **16**) and Romano-British (**Figure 5** no. **17**) occupation. There is a findspot of a Neolithic axe, and Iron Age and further Romano-British settlement (**Figure 5** nos. **19-22**), *c*. 400m to the north-west of the Site. Further medieval and post-medieval non-designated assets are situated to the south-west (**Figure 5** nos. **10-13**).

Table 9. Asset summary

LISTED BUILDINGS SN		SMS		NON-DESIGNATED	
ON SITE	RESEARCH RADIUS	ON SITE	RESEARCH RADIUS	ON SITE	RESEARCH RADIUS
NA	NA	NA	NA	NA	7

There are a number of assets within the research area which may have their settings and therefore significance affected by development of the Site (**Table 10**).

Table 10. Designated assets with possible settings issues

DESCRIPTION	DESIGNATION*	SIGNIFICANCE	POTENTIAL INTERVISIBILITY
Kings Court Moated Site HE Ref. 1017276	Scheduled Monument	Highest Significance	1km distant
8 x Post-medieval residential buildings HE Refs. 1110332; 1172452; 1151937; 1305014; 1324576; 1110310; 1110311; 1110299	Grade II	Less than the Highest Significance	Υ



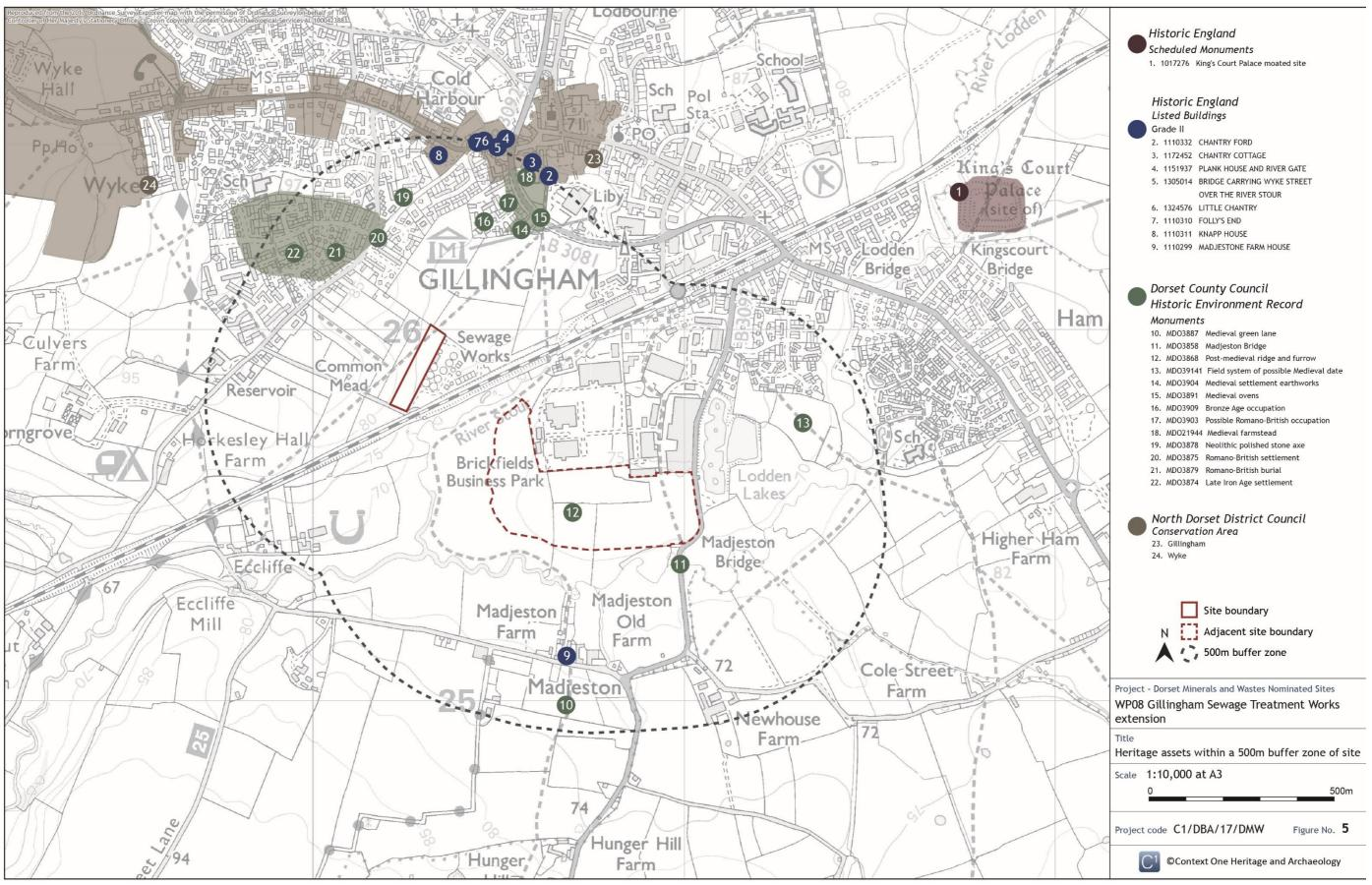


Figure 5. Heritage Assets within a 500m buffer zone of the Site



Reference: WP12

Site Name: Old Radio Station

Current use: Existing buildings

**Civil parish and district:** Bradford Peverell, West Dorset District Council

National Grid Reference: centred on SY 65525 90440

Site area: c. 3ha

Heritage assets on the Site and in the environs

A research buffer of 500m was utilised to assess the presence of archaeological sites and heritage assets (**Table 11**; **Figure 6**). There are no recorded designated assets on the Site, but there are three non-designated assets. These consist of post-medieval chalk pits (**Figure 6** no. **20**), an Early Bronze Age to Romano-British field system which also surrounds the Site for some distance (**Figure 6** no. **18**), and the remains of the radio station itself (**Figure 6** no. **5**). There are two Scheduled Monuments within the research radius. These comprise a Bronze Age bowl barrow (**Figure 6** no. **1**), positioned just beyond the research area to the north-east, and a group of at least nine barrows (**Figure 6** no. **2**) to the south-west of the Site, covering an area *c*. 300m from the western boundary of the Site over a distance of *c*. 500m. Two further non-designated barrows are situated within this group (**Figure 6** nos. **3** & **16**), with a ring ditch adjacent which may indicate another example (**Figure 6** no. **15**). A further barrow is positioned *c*. 450m to the south-south-east (**Figure 6** no. **7**). There are further prehistoric field systems *c*. 300m to the south-west of the Site (**Figure 6** no. **13**), and a late prehistoric trackway and field systems *c*. 200m to the north-east of the Site (**Figure 6** nos. **21** & **23**). The main road, which forms the southern boundary of the Site, is the Dorchester to Exeter Roman road (**Figure 6** no. **25**). There are medieval and post-medieval chalk extraction pits on all sides of the Site (**Figure 6** nos. **4**, **6**, **8**, **11**, **14**, **19**, **20**, **22** & **24**). A 20<sup>th</sup> century military camp was situated to the north-west of the Site (**Figure 6** no. **17**).

Table 11. Asset summary

LISTED BUILDINGS		SMS		NON-DESIGNATED	
ON SITE	RESEARCH RADIUS	ON SITE	RESEARCH RADIUS	ON SITE	RESEARCH RADIUS
NA	NA	NA	2	3	23

There are a number of assets within the research area which may have their settings and therefore significance affected by development of the Site (**Table 12**).

Table 12. Designated assets with possible settings issues

DESCRIPTION	DESIGNATION*	SIGNIFICANCE	POTENTIAL INTERVISIBILITY
Bronze Age bowl barrow HE Ref. 1003225	Scheduled Monument	Highest Significance	Υ
Group of Bronze Age barrows HE Ref. 1002810	Scheduled Monument	Highest Significance	Υ



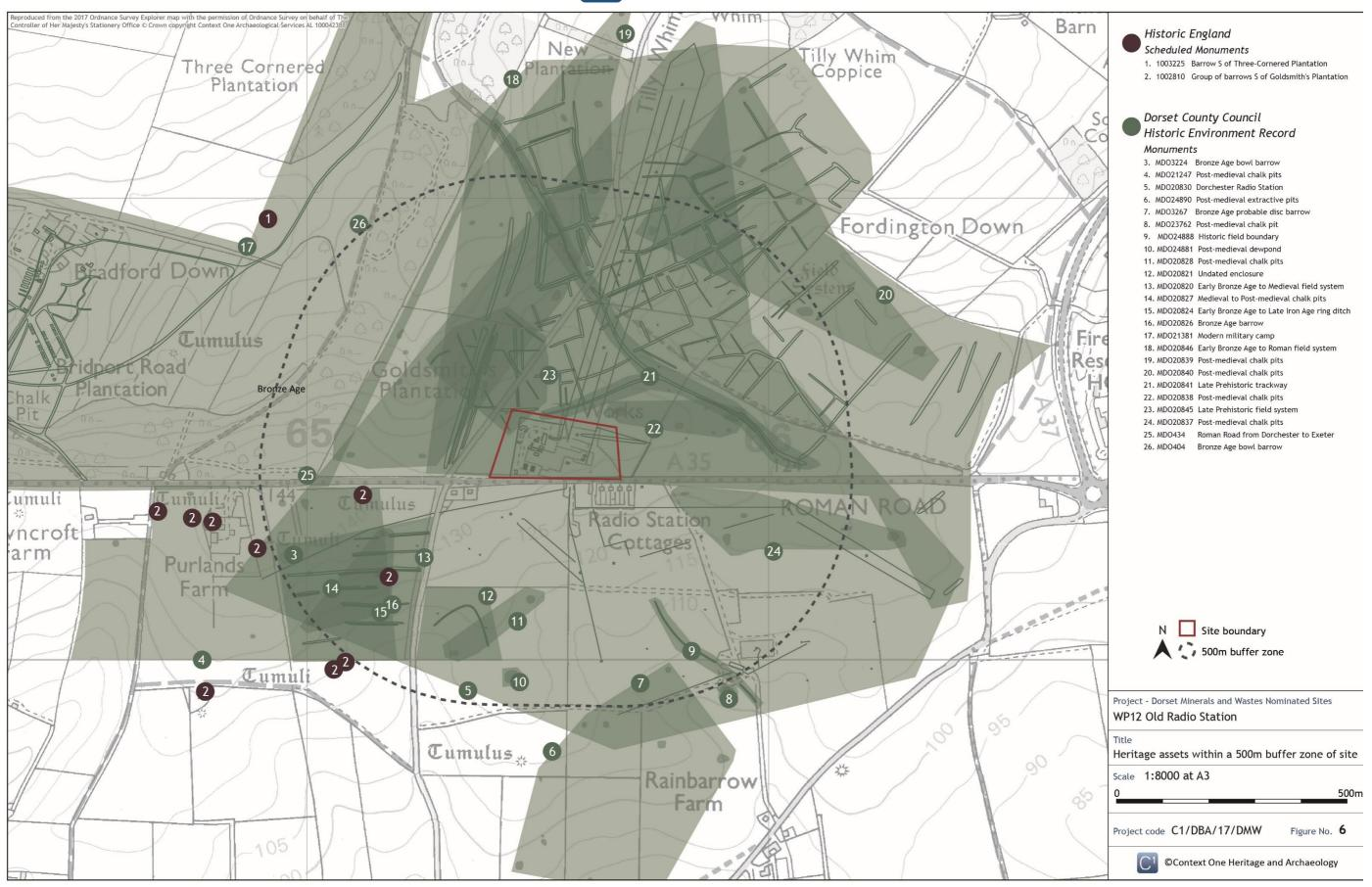


Figure 6. Heritage Assets within a 500m buffer zone of the Site  $\,$ 



Reference: WP11 Civil parish and district: Dorchester, West Dorset District

Council

Site Name: Loudsmill National Grid Reference: centred SY 71371 90101

**Current use:** Existing facility **Site area:** *c.* 0.91ha (of 3.44ha)

# Heritage assets on the Site and in the environs

A research buffer of 500m around the entire area of the Site was utilised to assess the presence of archaeological sites and heritage assets (Table 13; Figure 7). There are no recorded designated or non-designated assets on the Site. A single Scheduled Monument is immediately adjacent (Figure 7 no. 1). This comprises the area of the Mount Pleasant henge, which covers a c. 500m area along the southern side of the Site, as well as associated features, the Conquer Barrow and other Late Neolithic/Bronze Age barrows. There are also three Listed buildings in the area. The Grade I Listed home of the author Thomas Hardy, Max Gate (Figure 7 no. 2), c. 400m south-west of the existing sewerage works and c. 500m to the southwest of the area to be developed. Grade II Listed 79 St Georges Road, an early 19th century cottage is positioned c. 400m to the west of the Sewerage Works (Figure 7 no. 3), and Louds Mill, a Grade II Listed 18th century cloth mill (Figure 7 no. 4) is c. 50m to the north of the north-western corner of the Sewage Works. The Site is also surrounded by numerous nondesignated assets. To the north, the entire area is covered by post-medieval water meadows (Figure 7 nos. 6-8), whilst to the south there are a large number of assets either noted as part of the complex Scheduled area of Mount Pleasant, or additional probable prehistoric, Romano-British and undated features associated with it, in close proximity (Figure 7 nos. 12 & 14-32). There are probable later prehistoric field boundaries c. 400m to the south-east of the Site (Figure 7 no. 10). There is extensive prehistoric archaeology to the west and south-west of the sewerage works, including the Flagstones Neolithic enclosure (Figure 7 no. 48) and assets dating from the Neolithic through to the Romano-British, post-Roman and medieval period excavated or known as findspots in the same area (Figure 7 nos. 34-47 & 49-56). Further prehistoric, Romano-British, post-Roman and medieval assets are known to the north of the railway line to the west (Figure 7 nos. 57-66). There are also areas of post-medieval chalk extraction c. 450m to the south-east and south of the Site (Figure 7 nos. 9-**11**, **13** & **33**).

Table 13. Asset summary

LISTED BUILDINGS		SMS		NON-DESIGNATED	
ON SITE	RESEARCH RADIUS	ON SITE	RESEARCH RADIUS	ON SITE	RESEARCH RADIUS
NA	3	NA	1	NA	64

There are a number of designated assets within the research area which may have their settings and therefore significance affected by development of the Site (**Table 14**).

Table 14. Designated assets with possible settings issues

DESCRIPTION	DESIGNATION	SIGNIFICANCE	POTENTIAL INTERVISIBILITY
Henge Enclosure, Conquer	Scheduled	Highest Significance	Y – immediately adjacent
Barrow and Barrow	Monument		
Cemetery HE Ref. 1002463			
Max Gate HE Ref. 1110618	Grade I	Highest Significance	Υ
79 St Georges Road HE	Grade II	Less than the Highest Significance	Υ
Ref. 1119009			
Louds Mill HE Ref.	Grade II	Less than the Highest Significance	Υ
1119010			



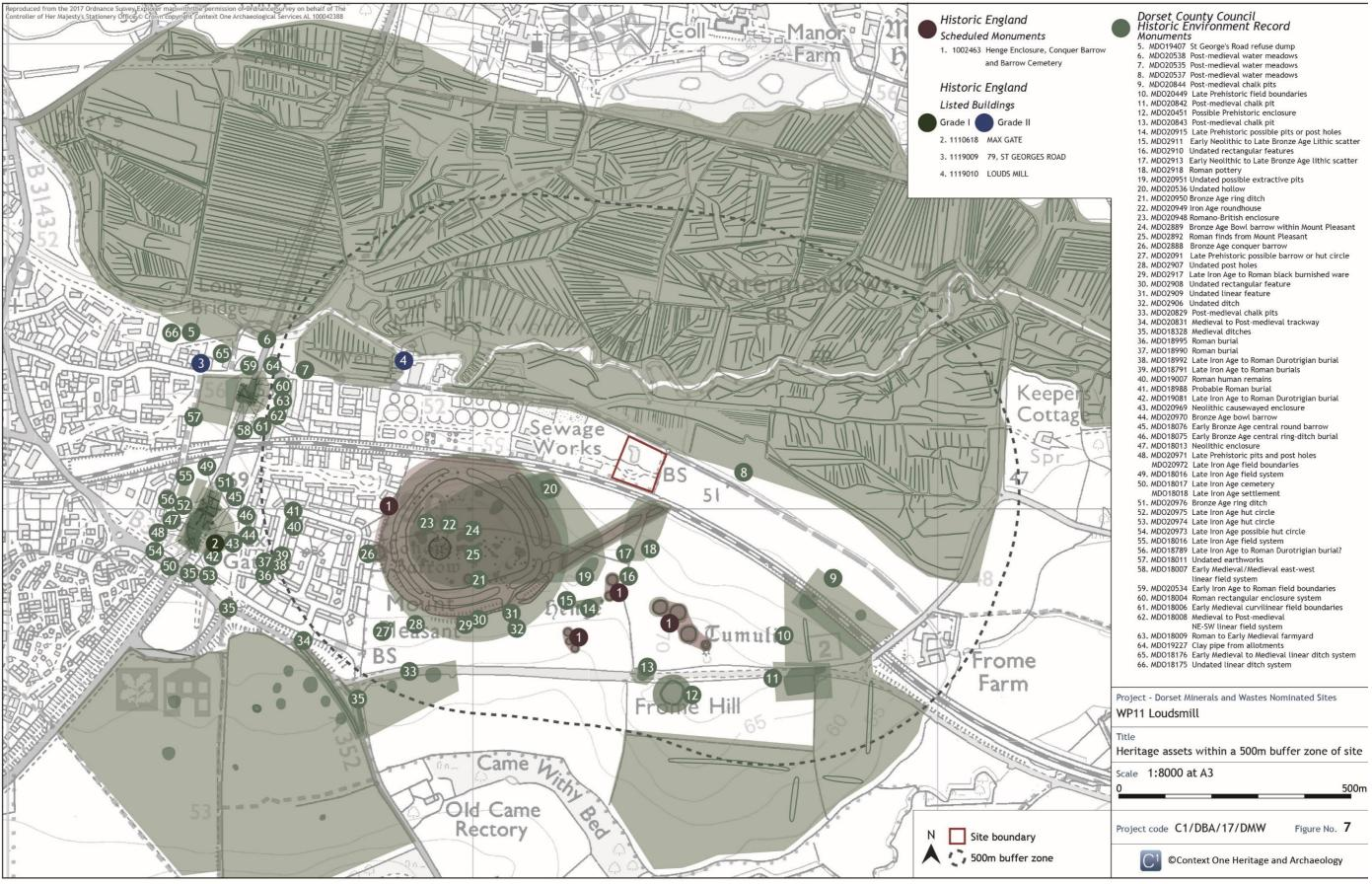


Figure 7. Heritage Assets within a 500m buffer zone of the Site



Reference: ND05

Site Name: Land South of Pimperne

**Current use:** Agriculture

Civil parish and district: Pimperne, North Dorset District Council

National Grid Reference: centred on ST 90364 08512

**Site area:** *c.* 4.08ha

### Heritage assets on the Site and in the environs

A research buffer of 500m was utilised to assess the presence of archaeological sites and heritage assets (**Table 15**; **Figure 8**). There are no recorded designated or non-designated assets on the Site. There are is a single Scheduled Monument, a Bronze Age bowl barrow, which lies *c*. 300 m beyond the research area to the east of the Site (**Figure 8** no. **1**). There are three Listed buildings/structures within the research area. A Grade II Listed 18<sup>th</sup> century milestone (**Figure 8** no. **3**) is situated *c*. 200m to the north of the Site. Bridge View is *c*. 350m to the north-north-east (**Figure 8** no. **2**), and comprises a row of four Grade II Listed 19<sup>th</sup> century cottages. Langbourne House, a brick, rubble and render Grade II Listed house, is situated *c*. 400m south-east of the Site (**Figure 8** no. **4**). The Pimperne Conservation Area is situated at the edge of the research area to the north (**Figure 8** no. **11**). There are a total of six non-designated assets within the research area. An undated trackway and associated field boundaries covering an area of *c*. 1km has been recognised from aerial photographs, and lies *c*. 300m to the east of the Site (**Figure 8** no. **7**). A further undated linear feature is situated *c*. 300m to the south-south-west. (**Figure 8** no. **6**). An area of medieval lynchets lies adjacent to the village *c*. 400m to the north of the Site (**Figure 8** no. **8**). A post-medieval farm cottage stands at Hammett's Farm, on the edge of the research area to the west (**Figure 8** no. **5**). There are four non-designated 19<sup>th</sup> century cottages in Prior Lane (**Figure 8** no. **9**), within the village, *c*. 350m to the north. These are close to a pond which was present in the later 19<sup>th</sup> century (**Figure 8** no. **10**).

Table 15. Asset summary

LISTED BUILDINGS		SMS		NON-DESIGNATED	
ON SITE	RESEARCH RADIUS	ON SITE	RESEARCH RADIUS	ON SITE	RESEARCH RADIUS
NA	3	NA	1	NA	6

There are a number of designated assets within the research area which may have their settings and therefore significance affected by development of the Site (**Table 16**).

Table 16. Designated assets with possible settings issues

DESCRIPTION	DESIGNATION	SIGNIFICANCE	POTENTIAL INTERVISIBILITY
Bowl Barrow	Scheduled	Highest Significance	Υ
HE Ref. 1020708	Monument		
Bridge View	Grade II	Less than the Highest	Υ
HE Ref. 1110835		Significance	
Milestone	Grade II	Less than the Highest	Υ
HE Ref. 1324315		Significance	
Langbourne House	Grade II	Less than the Highest	Υ
HE Ref. 1324314		Significance	



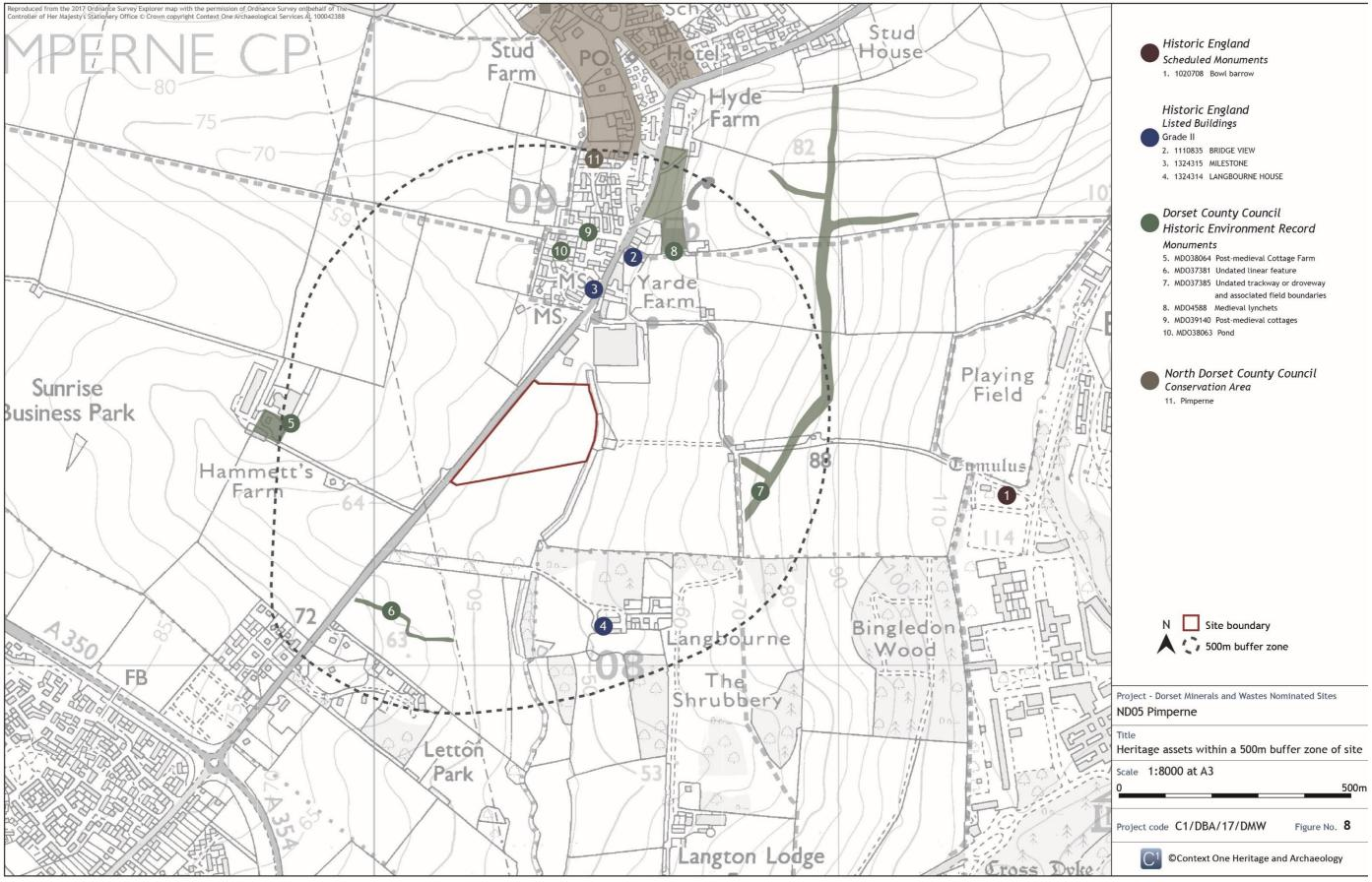


Figure 8. Heritage Assets within a 500m buffer zone of the Site



**Reference: WP06** Civil parish and district: Blandford Forum,

North Dorset District Council

Site Name: Land south of Sunrise Business Park National Grid Reference: centred on ST 389144 08252

Site area: c. 5.3ha

Heritage assets on the Site and in the environs

A research buffer of 500m was utilised to assess the presence of archaeological sites and heritage assets (**Table 1**; **Figure 9**). There are no recorded designated assets on the Site, but there is one non-designated asset. This is a probable prehistoric enclosure (**Figure 9** no. **7**), seen on aerial photographs. There are no Scheduled Monuments or Listed buildings within the research area. A total of 7 non-designated heritage assets (**Figure 9** nos. **5-6** & **8-12**) are located within the 500m buffer, to the south of the Site, with a further four (**Figure 9** nos. **1-4**) situated just beyond it to the north. These are, in the case of those to the south, mainly post-medieval in date and relate to the development of the outskirts of Blandford (**Figure 9** nos. **9-12**), with an undated feature also noted from aerial photography (**Figure 9** no. **8**) *c*. 150 to the south of the Site boundary. The post-medieval Cottage Farm (**Figure 9** no. **5**) is situated *c*. 500m to the north-east of the Site, with modern quarrying (**Figure 9** no. **6**) located *c*. 400m to the north-north-west. The potential for medieval and earlier archaeology in this area is reflected in the presence of medieval lynchets to the north-east of the Site (**Figure 9** nos. **3** & **4**) and an enclosure and findspot of a spearhead (**Figure 9** nos. **1** & **2**) *c*. 800m north of the Site.

Table 18. Asset summary

Current use: Agricultural

LISTED BUILDINGS		SMS		NON-DESIGNATED	
ON SITE	RESEARCH RADIUS	ON SITE	RESEARCH RADIUS	ON SITE	RESEARCH RADIUS
NA	NA	NA	NA	1	7

There are no designated assets within the research area which may have their settings and therefore significance affected by development of the Site.



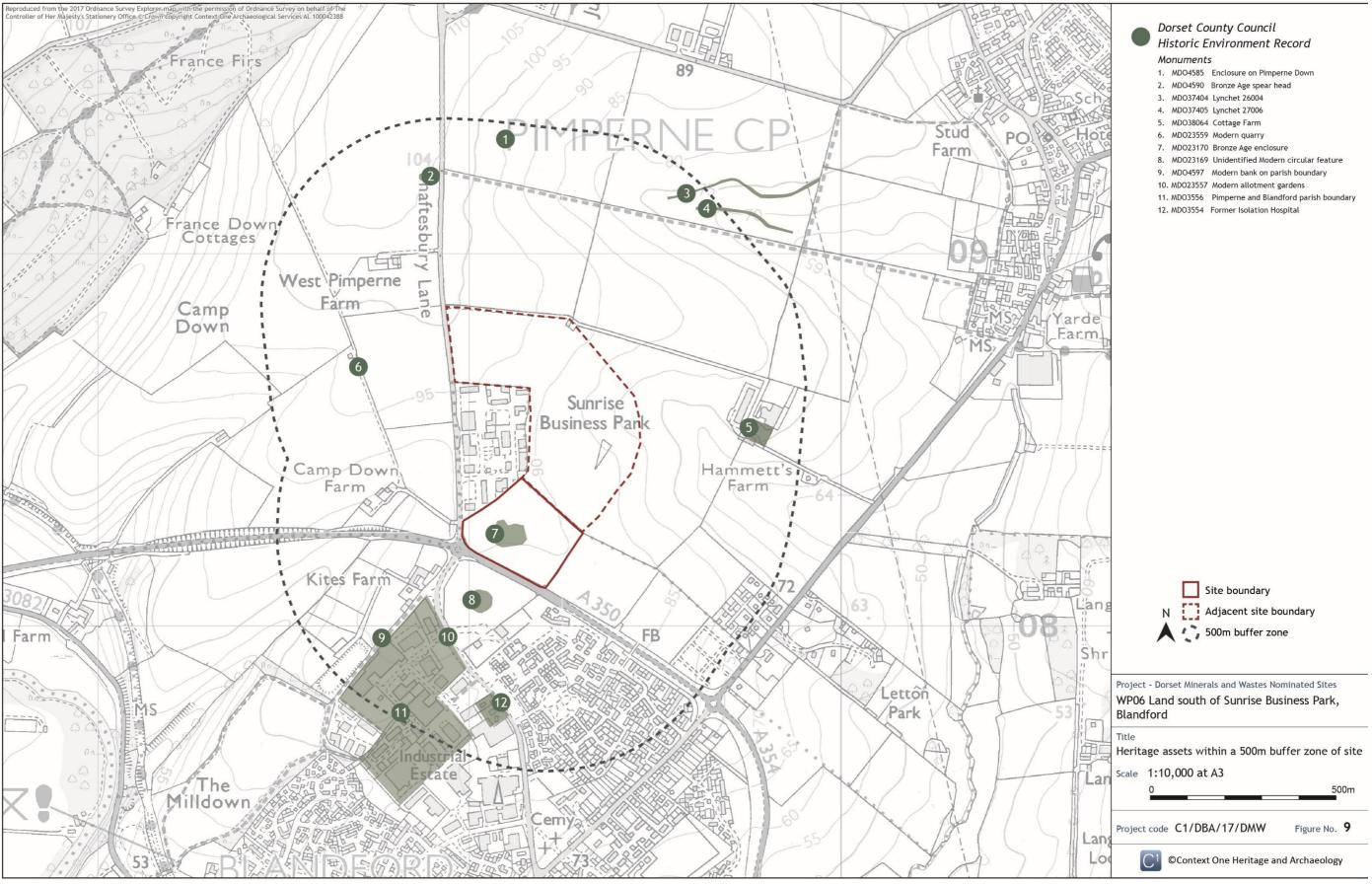


Figure 9. Heritage Assets within a 500m buffer zone of the Site